



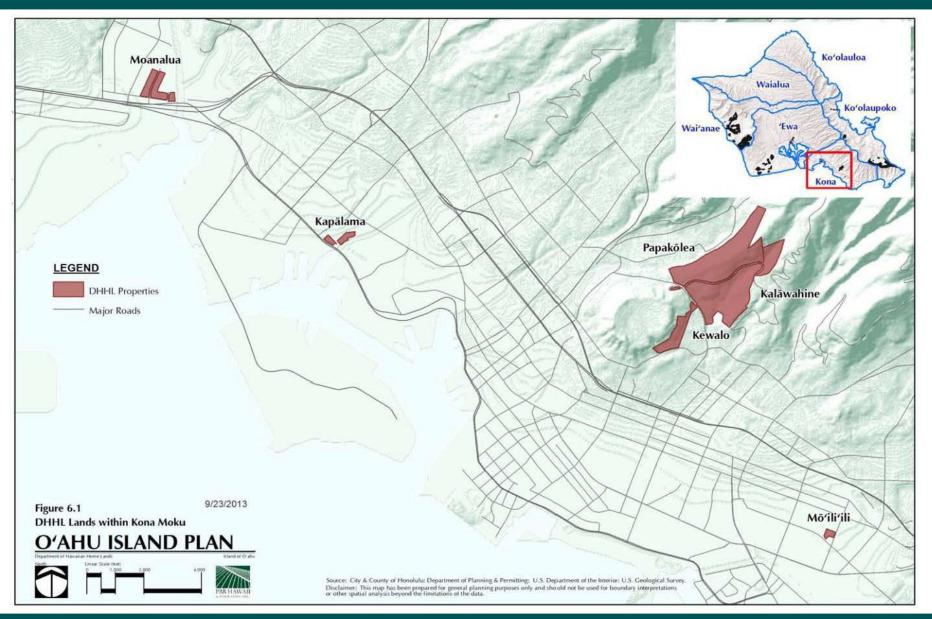
G-2

STATUS UPDATE - PLAN IMPLMENTATION IN THE KONA MOKU, ISLAND OF O'AHU

July 19 – 20, 2021



DHHL Landholdings: Kona Moku, O'ahu





Moanalua, Kapālama and Mō'ili'ili

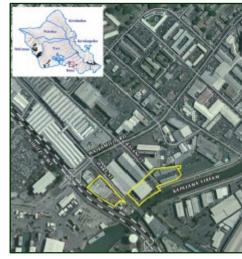
MOANALUA (15 acres)

KAPĀLAMA (5 acres)

- > Industrial use
- > Revenue generation
- ➤ Transit-oriented redevelopment opportunities



MOANALUA



KAPĀLAMA

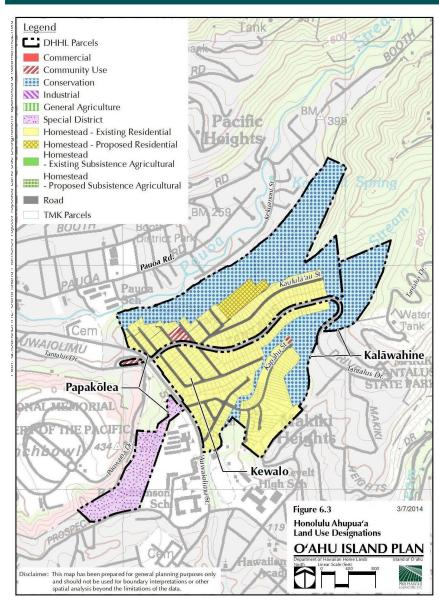
MŌ'ILI'ILI (2 acres)

- ➤ Former Bowl-o-Drome site
- ➤ DHHL high-rise affordable rental project





Papakōlea Region



PAPAKŌLEA REGIONAL PLAN UPDATE:

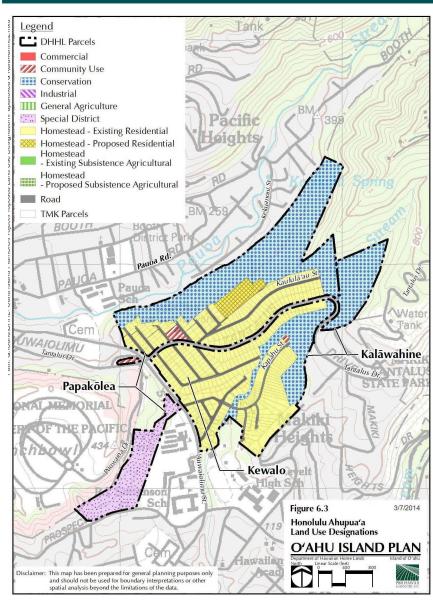
HHC Adopted: July 2020

VISION:

"Papakōlea, Kewalo and Kalāwahine homesteads, collectively called the Papakōlea region, is a native Hawaiian community that thrives on the traditions and values set forth by its founding members, and serves as a place of growth and learning for current and future generations."



Papakōlea Region



PRIORITY PROJECTS:

- ➤ Native Hawaiian Education and Culture Community Center / Hawaiian Homestead Kūpuna Supportive Living Center (combines two Priority Projects)
- ➤ Build a New Community Center
- ➤ Care Home for Kūpuna
- > Traffic Safety Program



Mahalo



DEPARTMENT OF HAWAIIAN HOME LANDS

www.dhhl.hawaii.gov